### **DAILY FLOOD BULLETIN**

31 January 2024

Private Bag 13184, Ministry of Agriculture, Water and Land Reform, Government Office Park, Namibia

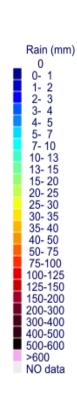
### Rainfall

Satellite images over the past 24 hours indicate scattered showers over the northeastern and northwestern parts of the country.

CHRS iRain-rainfall accumulation for the past 24 hours preceding 08h00 on 31.01.2024

<a href="http://irain.eng.uci.edu/">http://irain.eng.uci.edu/</a>











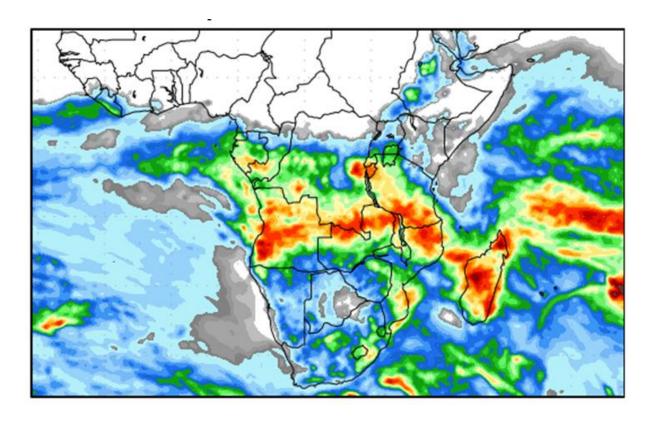


## DAILY FLOOD BULLETIN

31 January 2024

Private Bag 13184, Ministry of Agriculture, Water and Land Reform, Government Office Park, Namibia

Observe the rainfall forecast in the figure below from the National Centers for Environmental Prediction, Outlook for Africa-GrADS/COLA, 31 January – 08 February 2024.



Light to moderate showers are expected over most parts of the country, while heavy rains can be expected in the far northwestern part of the country during the period of 31 January – 08 February 2024.









## DAILY FLOOD BULLETIN

31 January 2024

Private Bag 13184, Ministry of Agriculture, Water and Land Reform, Government Office Park, Namibia

### **River Updates**

The Zambezi River at Katima Mulilo recorded a water level of 1.48m this morning.

The Okavango River level at Rundu recorded a slight decrease from 5.93m yesterday to 5.83m this morning. The present water level is higher than the same time last year (4.91m).

The Lower Orange River level at Blouputs and Sendelingsdrift has recorded 1.45m and 1.94m respectively this morning.

The Kunene River at Ruacana recorded a flow of 317.7m<sup>3</sup>/s this morning.

See the figures in the table below with today's river level readings from our gauging stations and site informants:

River	Site	One Week before	One day before	Today	Last Year	
		24-Jan-24	30-Jan-24	31-Jan-24	31-Jan-23	
Zambezi	Katima Mulilo	1.43	1.47	1.48	1.69	
Chobe	Chobe Water Villa	-	-	-	-	
	Ngoma Gate	-	-	-	-	
Kwando	Kongola	2.04	1.98	2.00	2.66	
Okavango	Nkurenkuru	3.32	2.84	2.82	2.82	
	Rundu	5.86	5.93	5.83	4.91	
	Divundu	3.37	3.54	3.57	2.91	
Kuiseb	Gobabeb	-	-	-	-	
	Schleslen	-	-	-	-	
Gaub	Greylingshof	-	-	-	-	
Fish/Orange	Seeheim	-	-	-	-	
	Tses	-	-	-	-	
	Ai-Ais	-	-	-	-	
	Blouputs (*)	-	1.56	1.45	-	
	Sendelingsdrift (*)	-	1.99	1.94	-	
Cuvelai	Shanalumono	-	-	-	-	
	Endola	-	-	-	-	
	Shahaingu	-	-	-	-	
	Engela	-	-	-	-	
Kunene	Ruacana Flows (m³/s (=)	324.90	322.10	317.7	275.1	

(-) no reading/ station down/negative reading

(=) information by courtesy NamPower

(\*) information by courtesy South Africa



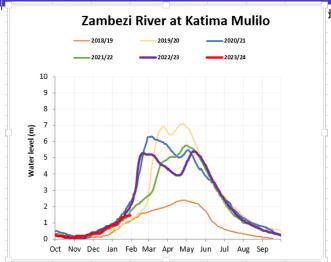




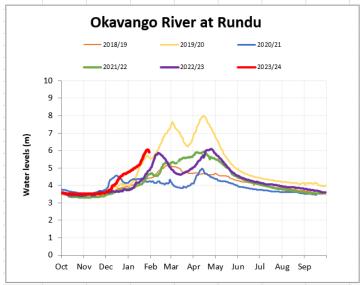


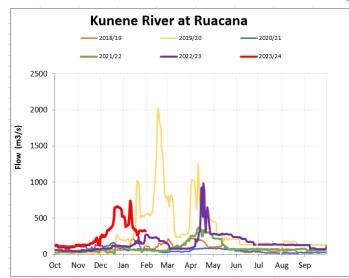
**DAILY FLOOD BULLETIN** 

31 January 2024



I Land Reform, Government Office Park, Namibia












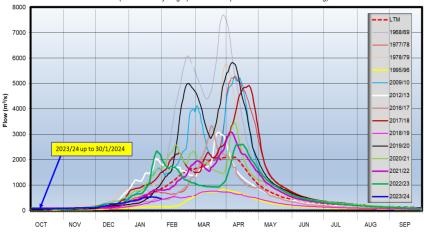


## **DAILY FLOOD BULLETIN**

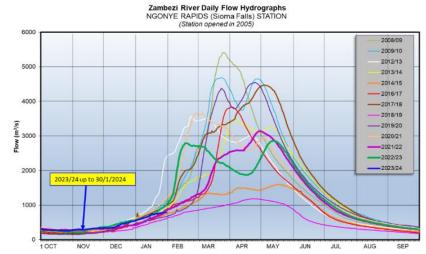
31 January 2024

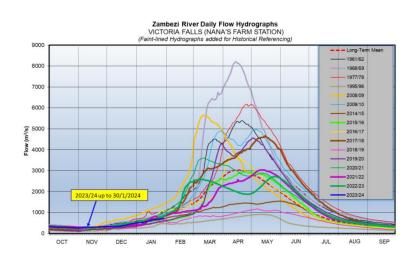
Private Bag 13184, Ministry of Agriculture, Water and Land Reform, Government Office Park, Namibia





Courtesy of Zambezi River Authority - Daily Hydrological Bulletin (31/01/2024)













## DAILY FLOOD BULLETIN

31 January 2024

Private Bag 13184, Ministry of Agriculture, Water and Land Reform, Government Office Park, Namibia

### Dam Levels

The total content of the country's major dams stood at 22.9% on 29 January 2024.

#### See the latest dam levels provided in the table below, information courtesy of Namwater.

Name of	Name of	Full Supply	This week on	Last Week	Last Season
RESERVOIR	River	Capacity	29/01/2024	22/01/2024	30/01/2023
		(Mm3)	(% Full Capacity)	(% Full	(% Full
			(*	Capacity)	Capacity)
SWAKOPPOORT DAM	Swakop				
		63.489	43.5	44.4	73.2
VON BACH DAM	Swakop				
		47.525	12.6	13.0	29.5
OMATAKO DAM	Omatako				
		43.499	0.0	0.0	2.5
FRIEDENAU DAM	Kuiseb	6.723	56.0	56.5	75.2
OTJIVERO MAIN DAM	White Nossob				
		9.808	5.1	5.2	19.2
OTJIVERO SILT DAM	White Nossob				
		7.795	0.0	0.0	0.9
TILDA VILJOEN DAM	Pump Storage				
		1.224	15.0	15.2	33.1
DAAN VILJOEN DAM	Black Nossob				
		0.429	8.0	8.0	26.3
HARDAP DAM	Fish				
		294.593	16.7	17.3	46.8
NECKARTAL DAM	Fish				
		857.420	85.9	85.9	93.0
NAUTE DAM	Loewen				
		83.580	43.1	43.7	73.5
OANOB DAM	Oanob				
		34.505	45.5	45.9	65.0
DREIHUK DAM	Hom				
		15.493	0.0	0.0	2.3
BONDELS DAM	Satco				
		1.103	0.0	0.0	0.0
OLUSHANDJA DAM	(Pump storage dam from				
	Calueque)	45.641	38.8	40.7	15.7
OMATJENNE DAM	Omatjene				
		5.063	0.0	0.0	0.0







